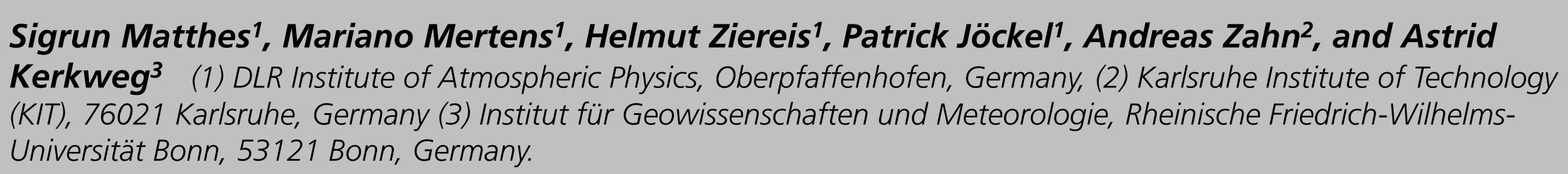
Deutsches Zentrum für Luft- und Raumfahrt e.V. in der Helmholtz-Gemeinschaft

Institut für Physik der Atmosphäre

Reactive Species in the upper troposphere and lower stratosphere: aircraft measurement and MECO(n) modelling



Abstract

→ **Reactive species** play an important role in the upper troposphere and lower stratosphere, as a changing chemical composition results in a changing radiative balance. Understanding key atmospheric processes in that region allows, e.g. quantifying the impact of aircraft emissions on composition and climate [1].

EMAC / MECO(n) modelling chain

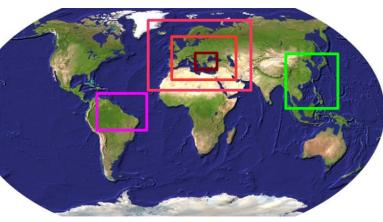
 \rightarrow The combined system MECO(n) constitutes a new research tool, bridging the global to the meso- γ scale for atmospheric chemistry research [6].







- → Hence, evaluating modelled concentrations of reactive species with aircraft **observations** (IAGOS, HALO mission ML-Cirrus) allows to assess representation of atmospheric processes. Reactive species provide an efficient access to synoptic scale patterns, on which we focus in this study
- \rightarrow We perform a specified dynamics simulation for the year 2014 with the modular global-regional chemistry-climate-model **MECO(n**), which combines global modelling [2] with regional nesting [3].

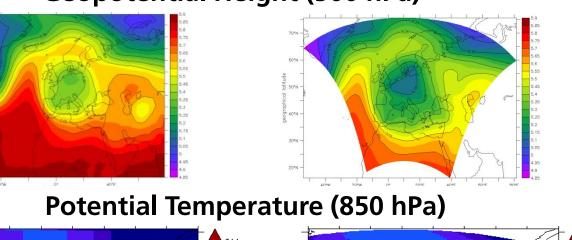


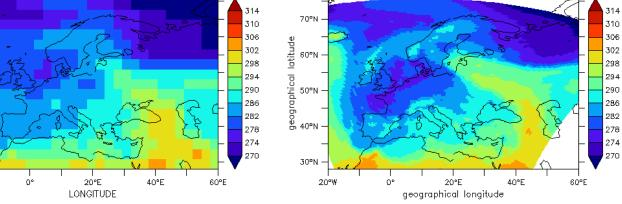
- \rightarrow We use MECO(1), MESSy-fied **ECHAM** and **COSMO** models nested 1-time, nudged to ECMWF reanalysis with comprehensive chemistry and diagnostics.
- \rightarrow During the ML-Cirrus measurement campaign in March and April 2014, target regions were Europe and the North Atlantic flight corridor (NAFC), where a high density of air traffic occurs, and aviation contribution is analysed. In this study we present results on reactive chemical species, in particular NO_v and **ozone** [4, 5].

Bridging of scales – Regional nesting in MECO(n)

- Requirements for design of model simulations to best support aircraft-based atmospheric observations are manifold and sometimes conflicting:
- → High spatial and temporal resolution of model representation
- → Short duration of simulations, computationally efficient
- ✤ Complex representation of considered species and processes

- \rightarrow In our simulations we use chemistry calculated with the chemistry sub-model consistently from the surface to the stratosphere including **stratospheric and** tropospheric chemistry. Geopotential Height (500 hPa)
- → EMAC and COSMO/MESSy are **parallelized** following a horizontal "domaindecomposition" including distributed memory.
- → COSMO upper boundary increased in high top version to about 40 km (60 levels).





Overview on model domains

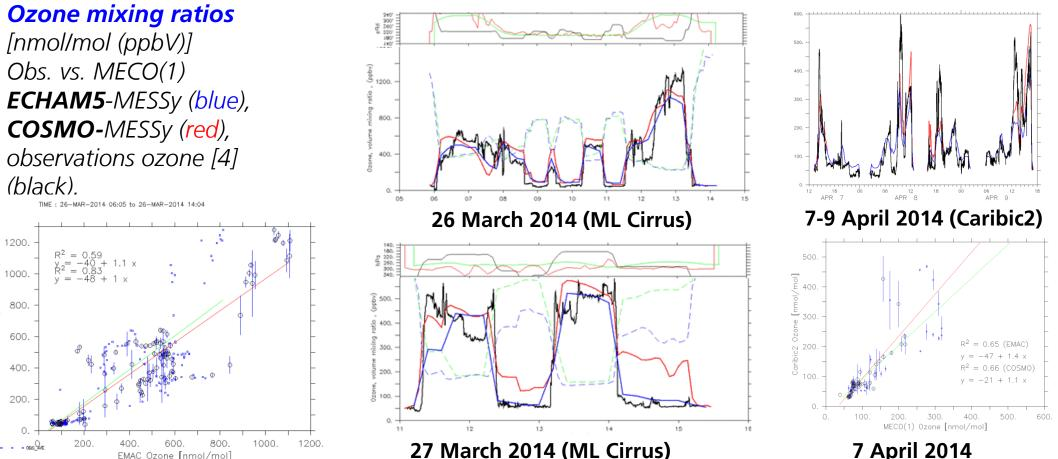
Model	Instance	Grid	Level	t [min]
EMAC	T42L90MA	128 x 64	90	12
COSMO	0,44° EU, L60	120 x 80	60	4

Ozone and NO_v concentrations

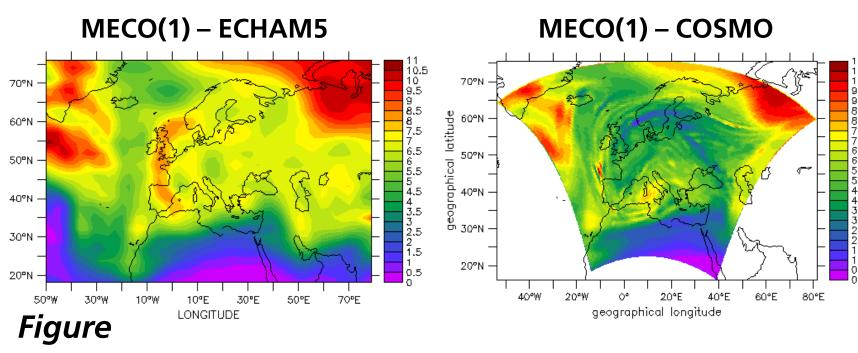
→ The highly structured **Modular Earth Submodel System (MESSy)** allows using specific submodules required for investigation.

Figure

Observations vs. MECO(1)



We apply the **nesting technique** to combine **high spatial resolution** in specific areas of interest with a **global** representation of the chemistryclimate-atmosphere-ocean system.

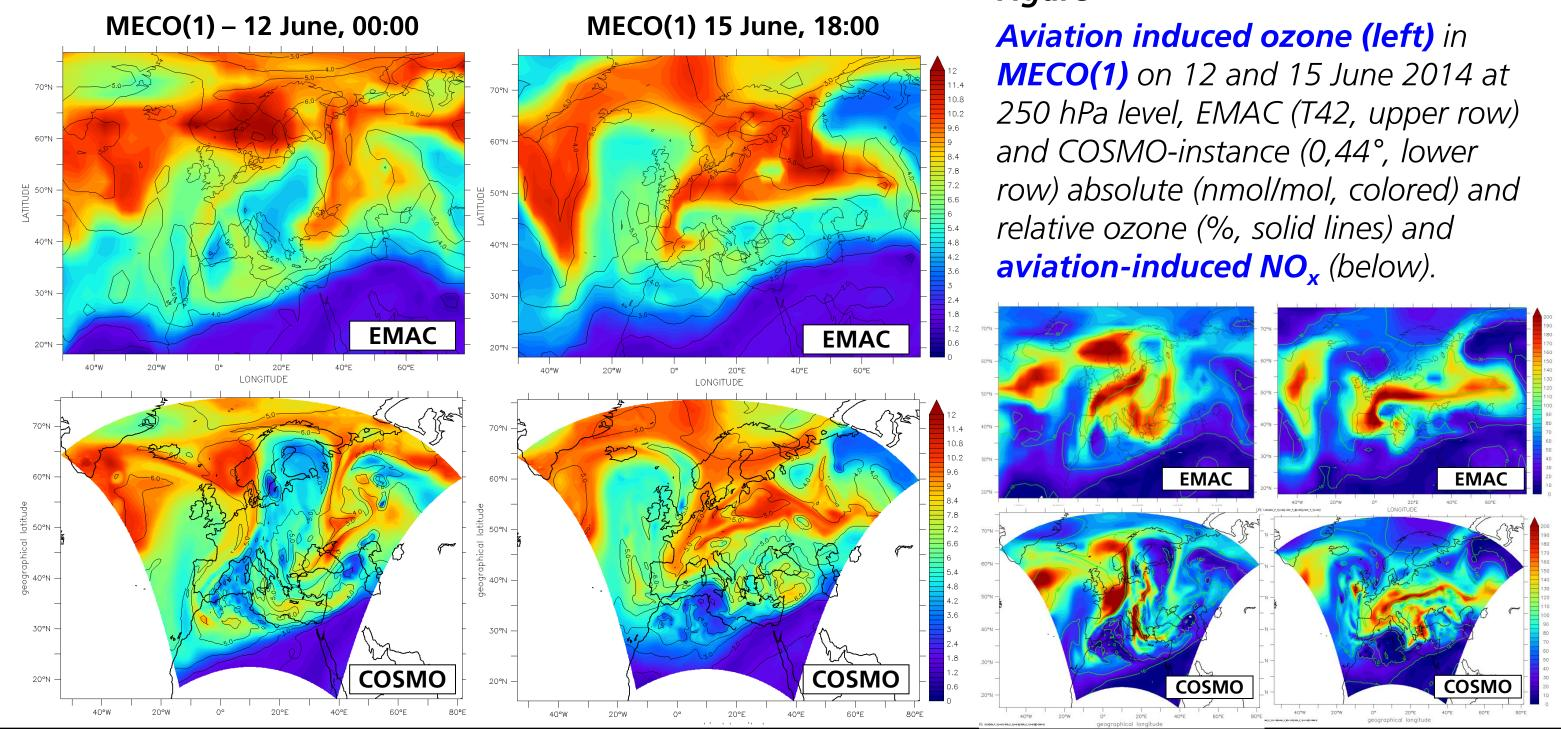


PV analysis on 340 K isentrope in MECO(1) on 26 March 2014 at 250hPa level. COSMO (right) identifies synoptic scale structure for transport of from air masses arctic vortex region to the North Atlantic (NAFC).

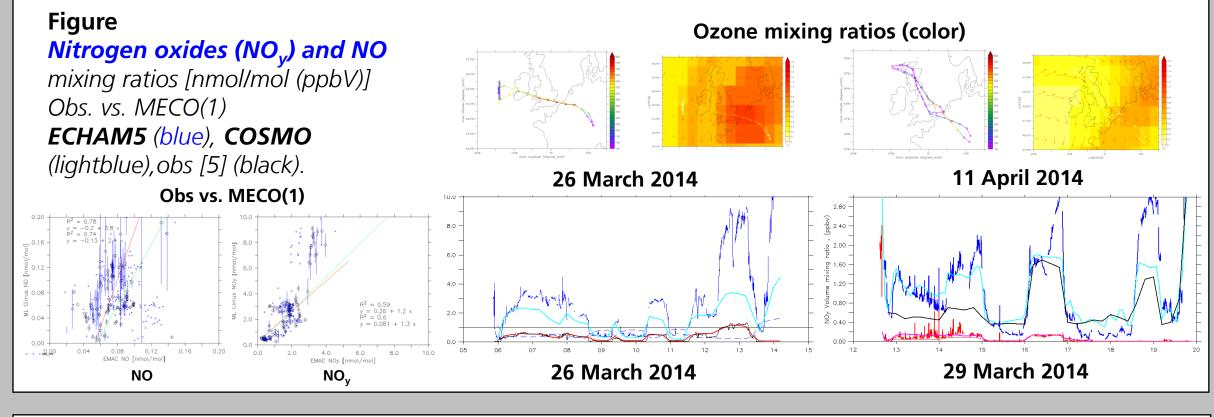
Objectives of hindcast simulation (1) to develop an operational **modelling system** for supporting aircraft measurement; and (2) to help **designing a campaign** for proof of evidence of aviation impact (NO_x-O₃).

Analysis of aviation impact

- → Comprehensive perturbation studies allows to identify individual contributions by comparing two distinct simulations with identical meteorology (QCTM offline mode).
- → Online model diagnostics identify regions of chemical ozone production (diagtrac), where air originates by PV diagnose on isentropes (VISO, box above), or analysis with high temporal resolution on measurement aircraft trajectories (s4d, right box).
- → Regions with high aviation contribution are geographical confined and vary strongly with time. They are linked to synoptic scale patterns. Figure



- \rightarrow MECO(1) model reproduces observed aircraft ozone observations with, in certain situations, slightly higher correlation in COSMO.
- \rightarrow In specific synoptic situations modelled values tend to be too low due incomplete representation, e.g. missing out downward transport of stratospheric air in tropopause fold, or latitudinal transport.



Conclusion

> Overall objective is to help to provide **proof of evidence** of atmospheric impact of aviation emissions by using aircraft based

Acknowledgements

Part of this work has been supported by Eco2Fly, DLR project (2017-2020), comprising research to identify mitigation potential for aviation climate impact. Observational data were provided by IAGOS, Caribic2 and ML-Cirrus campaign team. High performance computing (HPC) simulations were performed at the Deutsches Klimarechenzentrum (DKRZ) in Hamburg.

Deutsches Zentrum für Luft- und Raumfahrt e.V. in der Helmholtz-Gemeinschaft

measurements.

- \rightarrow MECO(n) allows nesting of COSMO in EMAC with identical **chemical setups**, and a high consistency of meteorological and chemical species, show here for MECO(1) high top version (L60).
- → Analysis of measurement campaigns from national research aircraft e.g. HALO, Falcon, IAGOS can be supported.



References

[1] S. Matthes, M. Mertens, P. Jöckel, H. Ziereis, A. Zahn and A. Kerkweg, Hindcast of aircraft measurements over Europe with MECO(n) for assessing impact of aviation emissions, CLM Assembly, September 2016, Lüneburg, Germany (2016). [2] P. Jöckel, et al, Earth System Chemistry integrated Modelling (ESCiMo) with the Modular Earth Submodel System (MESSy) version 2.51, Geosci. Model Dev., 9, 1153–1200, doi: 10.5194/gmd-9-1153-2016, (2016). [3] M. Mertens, A. Kerkweg, P. Jöckel, H. Tost, and C. Hofmann, The 1-way on-line coupled model system MECO(n) – Part 4: Chemical evaluation (based MESSy v2.52), Geosci. Model Dev., 9, 3545-3567, doi:10.5194/gmd-9-3545-2016 (2016). [4] A. Zahn, J. Weppner, H. Widmann, K. Schlote-Holubek, B. Burger, T. Kühner, and H. Franke, Atmos. Meas. Techn., 5, 363-375, 10.5194/amt-5-363-2012, 17 2012. 18 (2012). [5] H. Ziereis, H. Schlager, and P. Schulte, Distributions of NO, NO_x, and NO_y in the upper troposphere and lower stratosphere between 28° and 61°N during POLINAT 2, J. Geophys. Res., 105, 3653-3664 (2000).

[6] A. Kerkweg, P. Jöckel, The 1-way on-line coupled atmospheric chemistry model MECO(n) – Part 1: Description limitedarea atmospheric chemistry model COSMO/MESSy Geosci. Model Dev., 5, 87–110, doi:10.5194/gmd-5-87-2012 (2012)

> Institut für Physik der Atmosphäre http://www.dlr.de/ipa